
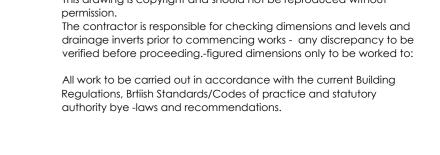
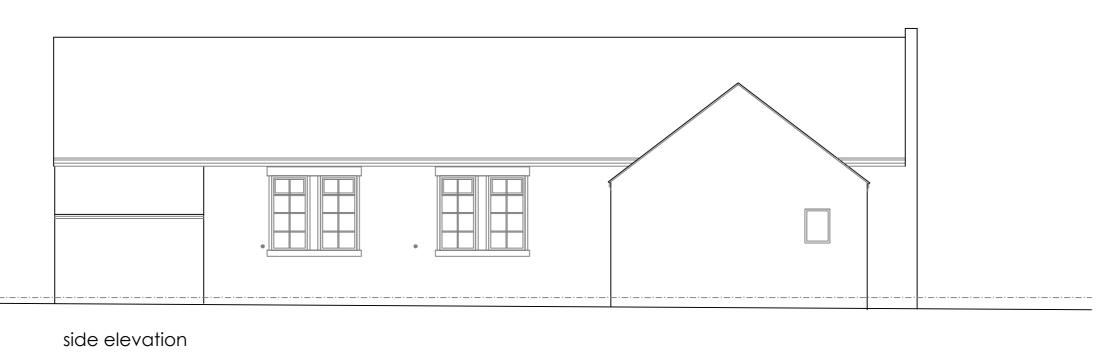
24/2326N First Friends Pre School Vincent Street, Crewe





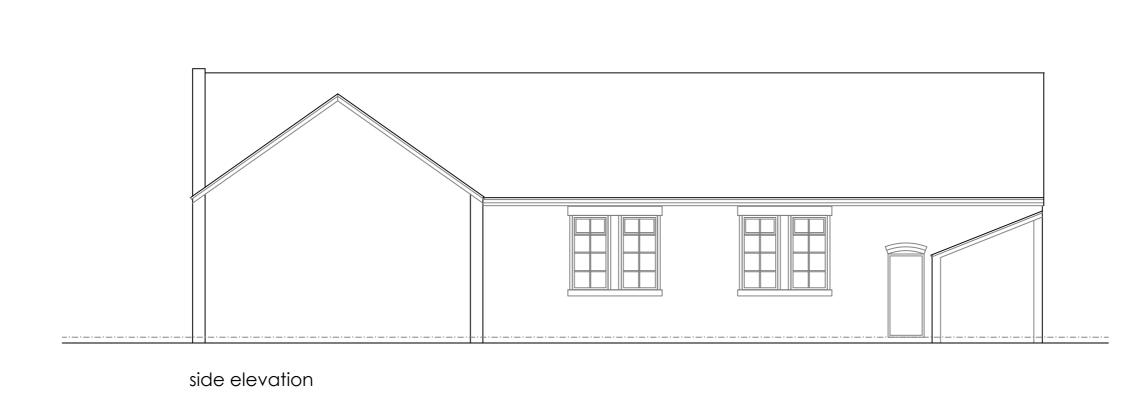
This drawing is copyright and should not be reproduced without

Revision	Comments	Date
Α	Elevations added	July 2024
В	rooms increased in size	Sept 2024
С	layout amended	Oct 2024
D	layout amended	Oct 2024
Е	layout amended	Nov 2024





front elevation







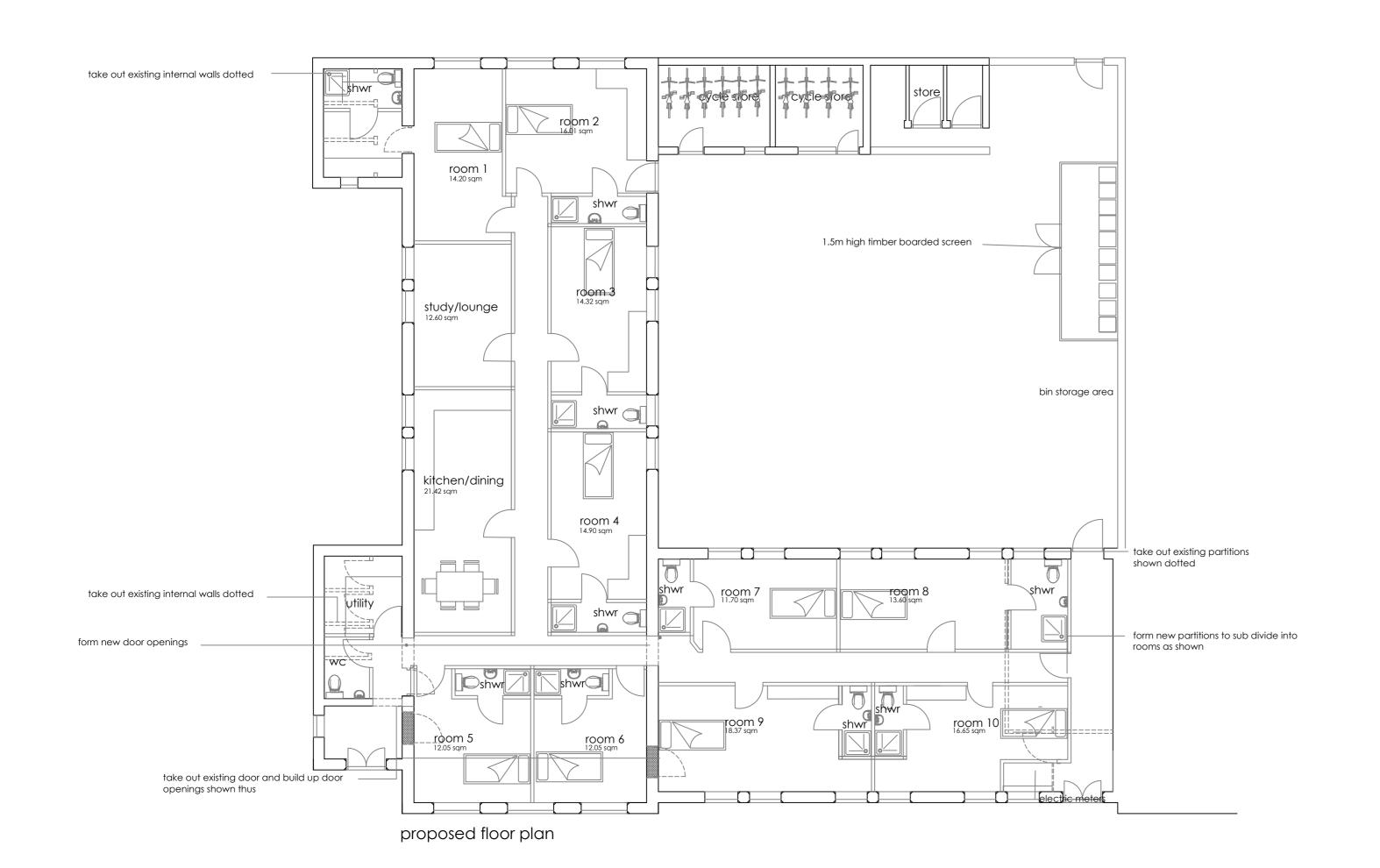


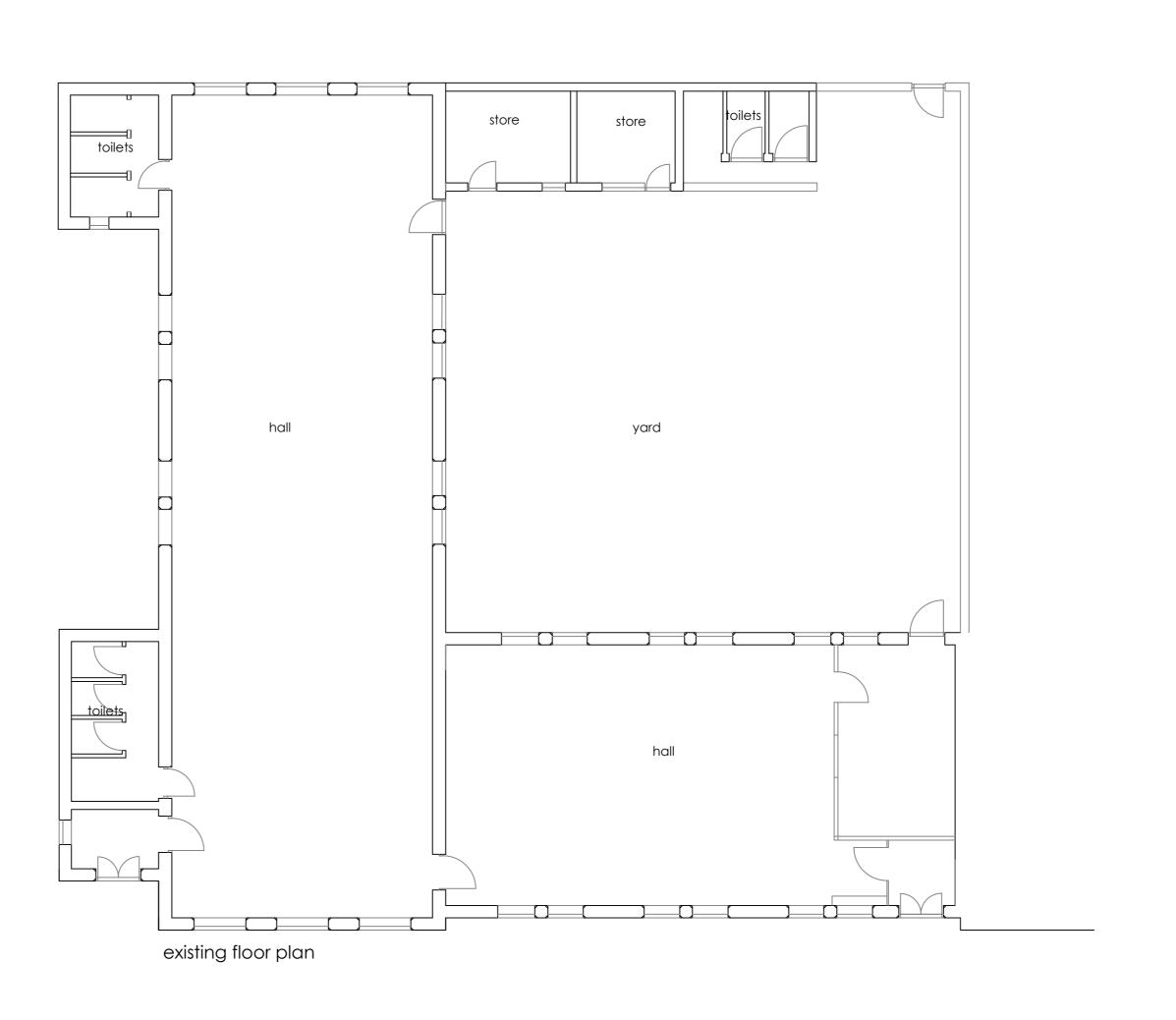
Produced on 04 April 2024 from the Ordinance Survey National Geographic Database and incorporating surveyed revision available at this date.

This nap shows the area bounded by 371135 355710,371277 355710,371277 355852,371135 355852,371135 355710

Crown copyright and database rights 2024 OS 100054135. Supplied by copia ltd trading as UKPlanningMaps.com a licensed Ordinance Survey partner (OS 100054135).

Data licence expires 04 April 2025. Unique plan reference: v2e//1082400/1457253





Robert Berry MCIAT

Architectural services

10 Truro Close, Congleton, Cheshire, CW12 3BD
1: 01260 279098 m: 07790 179093 e: robert.berry10@yahoo.co.uk

Skope Property Investments

Project

proposed alterations to former St Peters Church Hall, Vincent Street Crewe CW1 4AA

preliminary Scheme layout plan

Scale @A0 1:100

Date April 2024

Drg no 2379 /02 Rev E